

Cancelled - February 17, 2021 at 6:00 P.M.

Historic Landmark Commission meetings are available to all persons regardless of disability. If you require special assistance, please contact the Commission Secretary at (512) 332-8840, or write to 1311 Chestnut Street, Bastrop, TX 78602, or call Relay Texas through a T.D.D. (Telecommunication Device for the Deaf) at 1-800-735-2989 at least 48 hours in advance of the meeting.

1. CALL TO ORDER

2. CITIZEN COMMENTS

At this time, three (3) minute comments will be taken from the audience on any topic. To address the Commission, please submit a fully completed request card to the Commission Secretary prior to the meeting. In accordance with the Texas Open Meetings Act, if a citizen discusses any item not on the agenda, the Commission cannot discuss issues raised or make any decision at this time. Issues may be referred to City Staff for research and possible future action.

To address the Commission concerning any item on the agenda, please submit a fully completed request card to the Commission Secretary prior to the meeting.

3. ITEMS FOR INDIVIDUAL CONSIDERATION

- 3A. Consider action to approve meeting minutes from the January 20, 2021 Historic Landmark Commission Regular Meeting.
- 3B. Public hearing and consider action to recommend approval of a resolution to add a local Historic Landmark designation to the fireplace/chimney structure on 0.85 acres of Bastrop Town Tract A11, located near Farm and Willow Streets in Fisherman's Park, to be known as the Mason Chalmers Fireplace, and forward to the March 9, 2021 City Council meeting.
- 3C. Discussion on the Commission's history and past work towards implementation of Historic Landmark Preservation's Purpose and Intent.
- 3D. Discussion and possible action on recommendations to Planning & Zoning Commission on appropriate fence styles and sizes for the Bastrop Commercial National Register District and the Iredell Historic District.

4. UPDATES

- 4A. Update on the Joint Planning & Zoning Commission and City Council meeting on January 28, 2021.
- 4B. Individual Requests from Historic Landmark Commissioners that particular items to be listed on future agendas (no group discussion allowed).

5. ADJOURNMENT

I, the undersigned authority, do hereby certify that this Notice of Meeting is posted in accordance with the regulations of the Texas Open Meetings Act on the bulletin board located at the entrance to the City of Bastrop City Hall, a place of convenience that is readily accessible to the public, as well as to the City's website, <u>www.cityofbastrop.org</u>. Said Notice was posted on the following date and time: February 12, 2021 5:15 p.m. and will remain posted for at least two hours after said meeting has convened.

ennifer C. Bills, Assistant Planning Director



MEETING DATE: February 17, 2021

AGENDA ITEM: 3A

TITLE:

Consider action to approve meeting minutes from the January 20, 2021 Historic Landmark Commission Regular Meeting.

STAFF REPRESENTATIVE:

Debra Adams, Commission Secretary/Permit Technician

ATTACHMENTS:

· January 20, 2021 Meeting Minutes



HISTORIC LANDMARK COMMISSION MEETING

Meeting Minutes

The City of Bastrop Historic Landmark Commission met Wednesday, January 20, 2021 at 6:00 p.m. in the Bastrop City Council Chambers, 1311 Chestnut Street, Bastrop, Texas.

1. CALL TO ORDER

The Chair called the meeting to order at 6:02 pm.

Commissioners:	
Blake Kaiser, Chair	Present
Christine Cartwright	Present
Pablo Serna, Vice-Chair	Present via Phone
Susan Long	Present
Matt Lassen	Present
Janean Whitten	Present
Cheryl Long	Present
<u>City Council Liaison:</u> Bill Ennis	Present
Staff:	

Present
Present
Present

2. CITIZEN COMMENTS

There were no citizen comments.

3. ITEMS FOR INDIVIDUAL CONSIDERATION

- 3A. Consider action to approve meeting minutes from the December 16, 2020 Historic Landmark Commission Regular Meeting.
 - Pablo Serna made a motion to approve and Janean Whitten seconded, and the motion carried unanimously.
- 3B. Public Hearing and consider action to approve a Certificate of Appropriateness for Demolition or Relocation to remove two residential structures at the First United Methodist Church, located on First United Methodist Church of Bastrop Subdivision, Lot 1, at 1204 and 1206 Water Street, for properties within the Iredell Historic District.
 - Ms. Bills presented the item.
 - Photos were provided.
 - The Applicants were available for questions.

HISTORIC LANDMARK COMMISSION MEETING

Meeting Minutes

- Discussion commenced on removal of the houses. Serna asked about making sure that the orientation of future buildings would face Water Street. Bills stated that the B³ Codes require a build-to line, lot occupation, glazing and encroachments so future buildings would interact with the public frontage.
- No citizen comments were made.

Cheryl Long made a motion to approve the Certificate of Appropriateness for the removal of the two structures and Matt Lassen seconded. The motion carried unanimously.

- 3C. Consider action on a Certificate of Appropriateness for 0.48 acres of Building Block 2 West of Water Street, also known as the Richard Starke House, located at 703 Main Street to allow six-foot tall posts on a 52-inch-tall open panel fence along Main Street, designated on the National Register of Historic Places.
 - Ms. Bills presented the item. This item had been considered and approved at a
 previous meeting, but changes to the fence were made by the owner. Above the 52inch-tall fence panels, the owner left 18 to 22 inch fence posts, to allow for the
 hanging of lights and plants.
 - The Commission discussed the applicably of the pattern book, language that is used needs to be more specific. Fence does not match what was first submitted. Moving forward the Commission shouldn't allow revisions when the finished product does not matched what was approved.
 - The Applicant, Mike Kinslow, was available for questions.
 - A material sample was not available. Photos were provided.
 - No citizen comments were made.

Cheryl Long made a motion to approve the additional height of the fence posts at 18 - 22 inches above the 52-inch-tall panels. Matt Lassen seconded the motion as stated. The motion carried by a vote of 4-3 (Cartwright, Whitten, and Serna against).

- 3D. Consider action on a Certificate of Appropriateness for 0.48 acres of Building Block 2 West of Water Street, also known as the Richard Starke House, located at 703 Main Street to replace 12 windows with a prairie style window, designated on the National Register of Historic Places.
 - Ms. Bills presented the item.
 - A material sample was not available. Photos were provided.
 - The Applicant, Mike Kinslow, was available for questions.
 - · Discussion commenced on window style.
 - No citizen comments were made.

Christine Cartwright made a motion to approve and Susan Long seconded, and the motion carried unanimously.

3E. Consider action on a Certificate of Appropriateness for 0.184 acres of Building Block 5, West of Water Street, located at 710 Chestnut for a 42-inch-tall horizontal style metal fence along the front property line, for a site in the Iredell Historic District.

HISTORIC LANDMARK COMMISSION MEETING

Meeting Minutes

- Ms. Bills presented the item.
- A material sample was not available. Photos and a site drawing were provided.
- The Applicants, Bill and Lisa Gossett were available for questions.
- The Commission discussed that the site drawing showed a vertical fence, but the picture example showed a horizontal fence. The applicant clarified that they would like the horizontal fence. Bills pointed out that the front fence also includes 10-foot-tall posts with a top beam that will provide an entry feature.
- No citizen comments were made.

Matt Lassen made a motion to approve with the following conditions:

- 1. The span of each panel cannot exceed 60 inches on center.
- 2. Must have a continuous top rail.
- 3. Height cannot exceed 42 inches.
- 4. 10-foot-tall embellishment entry way allowed as shown.

Pablo Serna seconded the motion as stated. The motion carried unanimously.

- 3F. Discussion on the Commission's history and past work towards implementation of Historic Landmark Preservation's Purpose and Intent.
 - Mr. Bill Ennis provided information from the original creation of the Historic Landmark Commission and research that was done on properties that may be eligible for designation. Mr. Ennis provided documents for Commissioners to review and discuss at the next meeting.

Take documents home, review and will review at next meeting.

- 3G. Discussion and possible action on recommendations to Planning & Zoning Commission on appropriate fence styles and sizes for the Bastrop Commercial National Register District and the Iredell Historic District.
 - Ms. Bills informed the Commission that the Planning & Zoning Commission and City Council would be holding a joint meeting on January 28, 2021 to review upcoming code amendments. Changes to the fence requirements will presented as one of the items to consider for amendment. Once feedback is received, the HLC can begin to craft standards to recommend for adoption.

4. UPDATES

- 4A. Individual Requests from Historic Landmark Commissioners that items to be listed on future agendas (no group discussion allowed).
 - No requests were made, and no action taken.

Meeting Minutes

5. ADJOURNMENT

- · Matt Lassen made a motion to adjourn,
- · Cheryl Long seconded.
- Meeting adjourned by Chair at 7:30 pm.

Commission Chair

Commission Vice-Chair



MEETING DATE: February 17, 2021

AGENDA ITEM: 3B

ANT AN MA NI MICENT

TITLE:

Public hearing and consider action to recommend approval of a resolution to add a local Historic Landmark designation to the fireplace/chimney structure on 0.85 acres of Bastrop Town Tract A11, located near Farm and Willow Streets in Fisherman's Park, to be known as the Mason Chalmers Fireplace, and forward to the March 9, 2021 City Council meeting.

STAFF REPRESENTATIVE:

Jennifer C. Bills, AICP, LEED AP, Assistant Planning Director/Historic Preservation Officer

ITEM DETAILS:

	C The KURPERT PAPER A COULD VEHILL VEHILL VEHILL WAA VEHILLANS (17) 1988
Site Address:	Near Farm Street and Willow Street (Attachment 1)
Property Owner:	City of Bastrop
Current Use:	Park
Existing Place Type Zoning:	Civic Space (P-CS)
Designations:	None
And a second s	MUNT 107 F 135, FEY / ARCHITECT

BACKGROUND/HISTORY:

The City of Bastrop, as the property owners of Fisherman's Park is requesting the Historic Landmark Commission consider this property for local Historic Landmark designation, on behalf of the family of Mason Chalmers, represented by Ken Kesselus. Once the Commission makes a recommendation, it will be placed on the March 9, 2021 City Council agenda for public hearing and consideration.



For a structure or site to be designated as a local Historic Landmark, it must meet the criteria of Section 9.2.002 listed below. In Attachment 2, Mr. Kesselus has provided the history of the fireplace as the basis for meeting the eligibility criteria.

POLICY EXPLANATION:

Chapter 9 of the Bastrop Building Block (B³) Code SEC. 9.2.002 CRITERIA FOR HISTORIC LANDMARK STATUS

- (a) A Structure or Site is considered a local Historic Landmark if it is designated as a Recorded Texas Historic Landmark or State Archeological Landmark or is included on the National Register of Historic Places.
- (b) A Structure or Site also may be designated by the City as a Historic Landmark if it meets 2 or more of the criteria set out below.
 - (1) Possesses significance in history, architecture, archeology, or culture;

(2) Is associated with events that have made a significant contribution to the broad patterns of local, regional, state, or national history;

- (3) Is associated with the lives of persons significant in our past;
- (4) Embodies the distinctive characteristics of a type, period, or method of Construction;
- (5) Represents the work of a master designer, builder, or craftsman; or
- (6) Represents an established and familiar visual feature of the City.
- (c) Process for designation of historic landmarks.
 - (1) Owners of property being considered for designation as a historic landmark shall be notified prior to the Commission hearing on the recommended designation. The Commission shall provide notice to property owners within two hundred (200) feet of the property and conduct a public hearing.

The second second

- (2) After consideration by the Historic Landmark Commission, a recommendation regarding designations shall be submitted the City Council to conduct a public hearing and consider the designations of a historic landmark. The adoption of the landmark shall be through a resolution.
- (3) Upon designation of a historic landmark, the City Council shall cause the designation to be noted as follows:
 - (A) Recorded in the official real property records of Bastrop County.
 - (B) Designated on the historic resource map of the city.
 - (C) Provide the property owner with a plaque and require the installation indicating the designation of the landmark as a city historic landmark.

86th Legislature House Bill 2496

Effective May 25, 2019 the Texas State Legislature adopted additional regulations municipalities must follow for designating historic landmarks. Most of the regulations are

already present in the Bastrop Historic Landmark Preservation Ordinance. One additional requirement with which the city must comply is sending the property owner a statement the describes the impact of the designation to the property 15 days before the first hearing. Staff sent the City Manager's office this letter on January 29, 2021.

NOTIFICATION:

One property owner within 200 feet of parcel R24605 were notified of the public hearing on through posted mail on January 29, 2021. No comments have been received as of the writing of this report.

RECOMMENDATION:

Hold public hearing and consider action to recommend approval of a resolution to add a local Historic Landmark designation to the fireplace/chimney structure on 0.85 acres of Bastrop Town Tract A11, located near Farm and Willow Streets in Fisherman's Park, to be known as the Mason Chalmers Fireplace, and forward to the March 9, 2021 City Council meeting.

ATTACHMENTS:

- Attachment 1 Location Map
- Attachment 2 Property Description •
- Attachment 3 Pictures •





BA Heart of the Lost Pines Est. 1832

60 Fee

Chimney Historic Landmark Designation

1 inch = 50 feet

Date: 1/27/2021

Date: 1/2//2021 The accuracy and precision of this cartographic data is limited and should be used for information /planning purposes only. This data does not replace surveys conducted by registered Texas land surveyors nor does it constitute an "official" verification of zoning, land use classification, or other classification set forth in local, state, or federal regulatory processes. The City of Bastrop, nor any of its employees, do not make any warranty of merchantability and fitness for particular purpose, or assumes any legal liabity or responsibility for the accuracy, completeness or usefulness of any such information, nor does it represent that its use would not infringe upon privately owned rights.

Ν

February 6, 2021

To the City of Bastrop Historic Landmark Commission and City Council

Submitted by

- Bastrop Citizens: Forrest Chalmers, Sarah Chalmers, and Ken Kesselus
- and other nephews and nieces of Mason Chalmers Richard Kesselus, Tom Deal, Roy Chalmers, Clifford Ray Chalmers, Lee Chalmers Davis, Bronice Chalmers Merworth, and Chip Chalmers.

Mason Calhoun Chalmers, 1917 -2010, life-long Bastropian, fisherman, and lover of the beautiful and abundant stretch of the Colorado River that runs through Bastrop and Bastrop County, both donated and sold much of the land used to develop Fisherman's Park. We believe that it is highly appropriate that a historic designation be given to a chimney/fireplace there, the only remnant of Mr. Chalmers's hand-built cabin, constructed on the banks of the river solely by himself.

Our purpose is to ask you and the city council to grant historic designation to and affix a Bastrop historic marker on this chimney/fireplace, now standing at the center of Fisherman's Park, as a fitting tribute to the structure as well as his life and contributions to the Bastrop Community.

We understand that, since the city now owns the chimney/fireplace, representatives of Bastrop citizens must make application for the marker.

The following paragraphs describe the structure's compliance with all categories set out in the Historical Landmark ordinance.

- 1. Is associated with events that have made a significant contribution to the broad patterns of local, regional, state, or national history;
- 2. Is associated with the lives of persons significant in our past;

Mason Chalmers represented a family composed of many Bastrop citizens who for more than a hundred years have played significant roles in the life of this community. Voters elected his grandfather Calhoun Mason Chalmers to the office of county treasurer from 1904 until his death in 1922, and his aunt Bessie Warren later held the same office. Mason's uncle Tom Chalmers served on the Bastrop City Council in the 1960s, as did his nephew Ken Kesselus who also served as mayor in the 21st century. Many of Mason's uncles, aunts, nephews, and cousins contributed freely of their lives in many ways to make the community a better place to live. His aunt Bessie Warren, brothers Leroy and Tracy Chalmers, nephew Forrest Chalmers and niece Sarah Chalmers owned and operated the iconic Drive N Grocery in north Bastrop for more than 70 years. In Mason's last years, he became a popular and prominent figure on Main Street and other parts of Bastrop as he walked many miles each day wearing his trademark First National Bank cap and khaki trousers, often stopping along the way to engage others in conversation. One of ten children of Owen and Lutie Chalmers, Mason lived his entire life in Bastrop, except for the years of the World War II when he served in the US Army. Four of his brothers also saw military service - in the Marines, Navy, and Army Air Corps - making Mason's mother a rare "Five Star Mother."

The land that is now Fisherman's Park has a long history of use by individuals and all citizens over the nearly two centuries of the town's history. In the very early years of Bastrop, at a spot very near the Chalmers chimney/fireplace, the council designated springs for common use by all citizens. A later council declared all land immediately along the river as a town commons. Eventually, future councils sold this land to individuals. In the 1920s, Mason's parents rented the "old hospital," a large wooden house that stood where the First National Bank's drive in facility is now located. Owen Chalmers rented the nearby bottom, much of which is now the park, from Mr. Miley, and Mason and his brothers farmed the land to feed their large family, and they often gathered pecans there in order to make money.

By the 1950s, the ownership of the bottom fell into the hands of several owners, and three home were constructed there – one by a Mr. Henecke, one by Holmes Jenkins, and the third was Mason's cabin, built in 1956. Eventually, Mason acquired nearly a dozen acres of land now in the park. When the city desperately needed his property to expand a tiny park at the "boat docks," he sold most of it to the city for a more than a fair price to the citizens, and he donated another acre.

- 3. Possesses significance in history, architecture, archeology, or culture;
- 4. embodies the distinctive characteristics of a type, period, or method of Construction;
- 5. Represents the work of a master designer, builder, or craftsman;

The craftsmanship that Mason Chalmers exemplified constructing the chimney/fireplace represents the can-do, make-do skills of early Bastropians who used what they could find and learned by trial and error to produce what urban dwellers could provide through hiring professionals. They, like Mr. Chalmers, eventually produced effective structures. His craftmanship is a significant example of local folk architectural art. He used what he could find from the area near the cabin and around Bastrop for materials, and he built, with frugal ingenuity, a lasting, useful structure, as verified by the fact that the chimney/fireplace still works well and can be used as a park attraction and activity center.

6. Represents an established and familiar visual feature of the City.

Although the city tore down the cabin, it considered the chimney/fireplace a significant enough structure to leave it standing proudly on the bank of the river, in the center of the park and at the foot of one of its primary entrances. It is the only structure remaining from the land's pre-park use. In addition, in the 1990s, the city asked the Bastrop Junior High building trades class, under direction of Mason's nephew Richard Kesselus, to the attached slab and roof, thereby making the chimney/fireplace more than ever useful.

A final note:

While it might not fit the literal definition of your mission, we believe the following quote from a noted local historian and member of Bastrop County Historical Commission bears consideration.

Too often we focus too much, often exclusively, on honoring structures built by the rich and well-born, those that are fancy and famous, and the large and impressive. In the 21st century leaders in historic preservation have recognized this general bias and many involved have concentrated on recovering the story of the forgotten and excluded from past preservation and historic narrative – women, Native Americans, African Americans, and Hispanics. I believe that another neglected category includes people like most of us in Bastrop, the common and unfamous, the ordinary folk who should be considered extra-ordinary. Mason Chalmers is one of those, and I believe that structures like his chimney/fireplace fall into the category of preserving and honoring the exemplary work of such citizens.









MEETING DATE: December 16, 2020

AGENDA ITEM: 3D

TITLE:

Discussion on the Commission's history and past work towards implementation of Historic Landmark Preservation's Purpose and Intent.

STAFF REPRESENTATIVE:

Jennifer C. Bills, AICP, LEED AP, Assistant Planning Director/Historic Preservation Officer

BACKGROUND/HISTORY:

Council Liaison Ennis will be bringing information for this topic to the meeting.

Chapter 9 of the B³ Code contains purpose and the powers that have been established by the City Council.

SEC. 9.1.002 HISTORIC LANDMARK COMMISSION

- (e) The commission shall be empowered to:
 - (1) Approve or disapprove Certificates of Appropriateness, Demolition or Removal of historic Structures, and economic hardship applications.
 - (2) Conduct surveys and maintain an Inventory of significant historic, architectural, and cultural landmarks.
 - (3) Make recommendations to the City Council on the designation of historic landmarks, Historic Districts, Contributing and non-Contributing Structures.
 - (4) Make recommendations for properties to the National Register of Historic Places.
 - (5) Increase public awareness of the value of historic, cultural, and architectural Preservation by developing and participating in public education programs.
 - (6) To assist the City Council in the adoption of Design Guidelines for the exteriors of historic landmarks, properties located inside of Historic Districts, and Contributing and non-Contributing Structures, to address architectural and general design elements of Structures, including acceptable materials for Construction; appropriate architectural character, scale, and detail; acceptable appurtenances or Additions to new or existing Structures; and acceptable textures and ornamentation.
 - (7) Prepare and submit annually to the City Council a report summarizing the work completed during the previous year.
 - (8) To perform any other functions requested by City Council.

ATTACHMENTS:

Bastrop Building Block Code https://www.cityofbastrop.org/page/plan.home



MEETING DATE: December 16, 2020

AGENDA ITEM: 3E

TITLE:

Discussion on appropriate fence styles and sizes for the Bastrop Commercial National Register District and the Iredell Historic District.

STAFF REPRESENTATIVE:

Jennifer C. Bills, AICP, LEED AP, Assistant Planning Director/Historic Preservation Officer

BACKGROUND/HISTORY:

The HLC regularly reviews and approves fences in the City's historic districts. In order to provide guidance for code updates to streamline the fence process, the HLC can consider implementing basic fence style requirements with size and placement requirements.

To start this discussion, I requested Commissioners send in examples of Bastrop area fences. I have compiled the types of fences into several categories.

- Corrugated Metal
- Decorative Metal & Masonry
- Decorative Metal
- Horizontal Open Wood
- Looped Wire
- Masonry
- Open Picket
- Timber
- · Welded Wire
- Wire
- Wood Privacy

The examples collected are attached for discussion at the meeting.

Also, I've attached the City of San Antonio's Draft Fences in Historic District guide. This is a good starting point for the information the Commission can recommend for including into the B³ Codes.

POLICY EXPLANATION:

B³ Code - Authentic Bastrop Pattern Book Requirements

FENCE TYPES FENCE DESIGN Fences and walls further define private areas There are three parts of the perimeter fence. around a residential structure. Coordinate front yard fence, transition fence, and the design and materials of these elements privacy tence. with the design and materials of the house in front yard fence is located at the front of terms of color, materials, scale, and quality and detail. the lot and on the sides back 10 feet from the building facade. The design and installation of front yard, side yard, and rear yard fencing, as well as low On corner lots the fence should run 20 feet. walls and hedges, should not interfere with from the front of the building facade and street visibility and distance requirements. perpendicular to it. Fence design needs to be approved by the Rear fence can be on the property line, or DRE or the Town Architect. within 4 feet of it. FENCE HEIGHT MATERIALS Picket fence shall be made of painted wood. A Front yard fence should be no more than 36 20% transparency rate is required for front yard THE R inches high. picket fences. Transition fence is 12" to 18" higher than the fiont yard fence. Transition fence is typically stone or masonry or material appropriate to the principal building Privacy fence is usually 72" high. materials. A variety of fence design is encouraged and extended runs of similar fence design is discouraged.



RECOMMENDATION:

ATTACHMENTS:


- Attachment 1 Location Map
- Attachment 2 Project Description
- Attachment 3 Historic Photographs

1 de

- Attachment 4 Existing Façade
- Attachment 5 Proposed Artistic Façade Renderings
- Attachment 6 Proposed Façade Elevation Plans


Corrugated Metal

























































Horizontal Open Wood





Looped Wire












































Open Picket







































































Timber






Welded Wire


















FENCES IN HISTORIC DISRICTS

CITY OF SAN ANTONIO HISTORIC DESIGN GUIDELINES FENCES POLICY GUIDE

DRAFT JANUARY 2020

WHY ARE FENCES & WALLS IMPORTANT?

The historic use of fences and low retaining walls to identify front yard boundaries and provide privacy and security varies dramatically from district to district and from block to block within San Antonio's historic districts.

The types of fences and walls that are used are similarly eclectic. Where historic fences and walls do exist, they are important character-defining features that help reinforce the age and style of the principal building and often times the block. Front yard fences and walls play a large role in defining rhythm and pattern along the street edge. In some districts, non-historic fence materials, such as chain link, have been introduced over time.

This policy document provides owners guidance on when a replacing or installing a new fence and walls may be appropriate and what types of designs and configurations are found to be consistent with the Historic Design Guidelines.

(Images to be inserted)

NEW FENCES

While front yard fences are common throughout many historic districts, the appropriateness of installing a new fence on a property that does not currently feature one is determined by the site-specific conditions in relation to the immediate block and the individual historic district.

Typical conditions that where installing a new fence is *not* appropriate include:

- Properties that do not feature any historic fences within the immediate block. Chain-link and other non-conforming fences should not be cited as a supporting condition.
- Properties within an immediate block that predominantly features long natural lawns and/or a drop in slope at the public right-of-way. This development pattern is found in some areas of Monticello Park, Monte Vista, and Greenlawn Estates Historic Districts.

SPECIFICATIONS & DOCUMENTATION

When new fences are appropriate to the site-specific conditions of the property, applicants must also ensure that the style, height, and configuration of the fence line is also appropriate per the Historic Design Guidelines for Site Elements and the Unified Development Code 35-514.

- **REAR FENCE** Rear yard privacy fences should be no taller than 6 feet in height and feature wood construction. Historic evidence may support installing stone, masonry, or stucco walls.
- **FRONT FENCE** Front yard fences should match the height of neighboring fences or limited to 4 feet in height and be compatible with the heights of adjacent historic fences. Historic evidence may support installing stone, masonry, or stucco walls and fence bases.
- **FENCE STYLES** While maintaining respect to individual architecture styles and historic districts, the most common appropriate fence type includes (a) black wrought iron, (b) painted wood picket, and (c) wood-framed cattle-panel/hog-wire.
- **NONCONFORMING FENCES** Chain-link, barbed wire, corrugated metal, and make-shift fences should be avoided. Grandfathered items may be replaced with appropriate fencing but should not be reconstructed or expanded upon.
- **PEDESTRIAN GATES** Pedestrian gates should be located at the intersection the property's walkway and the public sidewalk. Pedestrian gates should relate to the design of the fence while maintaining the 4-feet height limit.
- VEHICLE GATES Vehicle gates should be set behind the front facade plane of the house and not span across the front of the driveway. A front vehicle gate may be considered if the site features an atypical condition including: (a) a wraparound porch, (b) a narrow driveway less than 10 feet wide, and/or (c) front driveways abutting rear yards or commercial properties. Electrical, mechanical, or solar collector equipment should be concealed and minimally visible if used.

(To include sample drawings for application materials.)



CHOOSING A DESIGN

The fence should relate to the architectural style of the house and the context of the historic district. A measured drawing or an example photo must be submitted for the proposed fence.

WROUGHT IRON - Most appropriate for Queen Anne, Folk Victorian, & German Venacular houses.





WOOD PICKET - Most appropriate for Craftsman, Colonial, & Folk Victorian style houses.

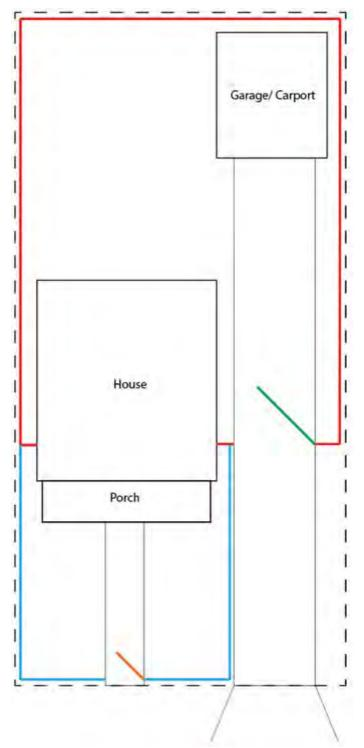


GARDEN LOOP -



DRAWING THE FENCE LINE

Applicants must also ensure that the style, height, and configuration of the fence line is also appropriate per the Historic Design Guidelines for Site Elements and the Unified Development Code 35-514. An accurate and labeled site plan depicting the proposed fence line must be submitted for each fence request.



EXAMPLE OF A SITE PLAN WITH AN APPROPRIATE FENCE LINE

- **REAR FENCE** Rear yard privacy fences should be no taller than 6 feet in height and feature wood construction.
- **FRONT FENCE** Front yard fences should match the height of neighboring fences or limited to 4 feet in height.
- PEDESTRIAN GATES Pedestrian gates should be located at the intersection the property's walkway and the public sidewalk.
 Pedestrian gates should relate to the design of the fence while maintaining the 4-feet height limit.
- VEHICLE GATES Vehicle gates should be set behind the front facade plane of the house and not span across the front of the driveway. A front vehicle gate may be considered if the site features an atypical condition including: (a) a wraparound porch, (b) a narrow driveway less than 10 feet wide, and/or (c) front driveways abutting rear yards or commercial properties.



RESOURCES

Office of Historic Preservation Staff. Consult with a historic preservation specialist to receive propertyspecific guidance on landscaping plans and the Historic Design Guidelines.

www.sapreservation.com | (210) 207-0035 | info@sapreservation.com

Your neighborhood association. Your registered neighborhood association can provide guidance on landscape characteristics, assistance in design and contractor referrals, and more. To find your association, visit **www.sanantonio.gov/nhsd/neighborhoods** or inquire with Office of Historic Preservation staff if you live in a historic district.